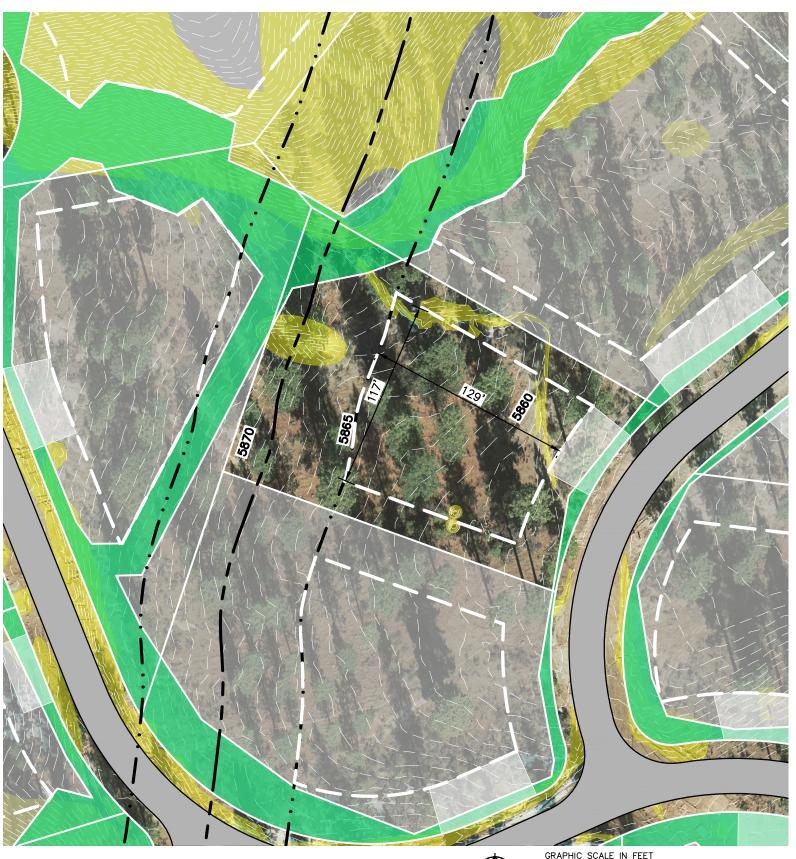
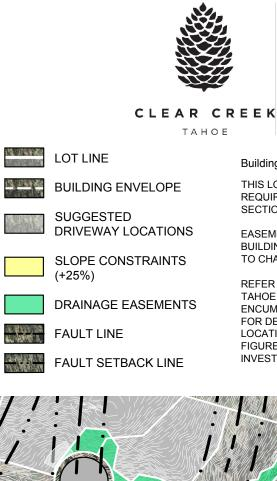
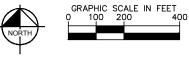
DWG I









GRAPHIC SCALE IN FEET 120

## HOMESITE 386

Lot Size: 0.80 Acres Building Envelope: 13,838 Sq. Ft.

THIS LOT MAY BE SUBJECT TO HILLSIDE GRADING REQUIREMENTS PER DOUGLAS COUNTY CODE SECTION 20.690.030 (K).

EASEMENTS, SETBACKS, DRIVEWAY ENVELOPES, AND BUILDING ENVELOPE ARE PRELIMINARY AND SUBJECT TO CHANGE WITH FINAL DESIGN.

REFER TO RECORDED FINAL MAP AND CLEAR CREEK TAHOE PROPERTY REPORT FOR ADDITIONAL ENCUMBRANCES, EASEMENTS, AND RESTRICTIONS FOR DEVELOPMENT OF THIS LOT, EXCLUDING FAULT LOCATIONS. FOR FAULT INFORMATION, REFERENCE FIGURE 2 OF THE 2021 QUATERNARY FAULT INVESTIGATION PREPARED FOR CLEAR CREEK TAHOE.



7900 Rancharrah Parkway Suite 100 Reno, Nevada 89511 775-200-1960

NOTE: THIS PLAN IS CONCEPTUAL IN NATURE AND HAS BEEN PR THE BENEFIT OF A SURVEY, TOPOGRAPHY, UTILITIES, CONTACT